

## **DISCUSSION PAPER SERIES**

IZA DP No. 11219

The Roles of Increasing Inequality and Divergent Urban Development in Understanding Spatial Polarization in Tel-Aviv

Tal Modai-Snir Maarten van Ham

DECEMBER 2017



### DISCUSSION PAPER SERIES

IZA DP No. 11219

# The Roles of Increasing Inequality and Divergent Urban Development in Understanding Spatial Polarization in Tel-Aviv

**Tal Modai-Snir** *Delft University of Technology* 

Maarten van Ham

Delft University of Technology and IZA

DECEMBER 2017

Any opinions expressed in this paper are those of the author(s) and not those of IZA. Research published in this series may include views on policy, but IZA takes no institutional policy positions. The IZA research network is committed to the IZA Guiding Principles of Research Integrity.

The IZA Institute of Labor Economics is an independent economic research institute that conducts research in labor economics and offers evidence-based policy advice on labor market issues. Supported by the Deutsche Post Foundation, IZA runs the world's largest network of economists, whose research aims to provide answers to the global labor market challenges of our time. Our key objective is to build bridges between academic research, policymakers and society.

IZA Discussion Papers often represent preliminary work and are circulated to encourage discussion. Citation of such a paper should account for its provisional character. A revised version may be available directly from the author.

IZA DP No. 11219 DECEMBER 2017

### **ABSTRACT**

## The Roles of Increasing Inequality and Divergent Urban Development in Understanding Spatial Polarization in Tel-Aviv

Many studies of urban and neighbourhood change investigate changes in the relative positions of neighbourhoods within an urban region, without looking at the underlying processes. Often, changes in socio-spatial structures reflect intensifying socio-spatial divisions caused by both increasing inequality and urban development processes. This paper will examine the roles of increasing inequality and urban-development processes in reshaping the socio-spatial structure of the Tel-Aviv metropolitan area in Israel. Tel-Aviv is an interesting case study because of the persistent north-south socioeconomic divide. During the research period (1995–2008) inequality in Israel has risen substantially following the integration in the global economy; at the same time, the metropolitan area went through extensive urban development and expansion to the rural fringe. To examine the contributions associated with increasing inequality and urban-development processes to income changes among metropolitan neighbourhoods, we use a method that was originally presented in the context of individual income mobility and recently applied in the context of neighbourhood change. The results show that urban processes and inequality intensified the historical divide in different ways, and each factor can be associated with a typical spatial pattern. The interaction between the factors is diverse; in some places they reinforced each other, whereas in some they operated at opposite directions and offset each other.

**JEL Classification:** O18, P25, R23

**Keywords:** neighbourhood change, socioeconomic change, spatial

polarization, socio-spatial structure, inequality, socio-spatial

divide

#### **Corresponding author:**

Tal Modai-Snir
OTB – Research for the Built Environment
Faculty of Architecture and the Built Environment
Delft University of Technology
P.O. box 5043
2600 GA, Delft
The Netherlands

E-mail: t.modai-snir@tudelft.nl

#### Introduction

One of the greatest concerns regarding contemporary cities is the decades-long upsurge in their internal socio-spatial inequalities. Globalisation processes during the last decades have been associated with increasing social inequality and polarisation (Sassen, 1991), and many scholars claimed that these processes translated into intensified spatial divisions within cities. Especially, this has been claimed to affect cities that have dominant roles in the global economy. Emerging patterns have been conceptualized as "Dual city" (Castells & Mollenkopf, 1991), "Divided city" (Fainstein, Gordon, & Harloe, 1992), and the "new age of extremes" (Massey, 1996), referring to the rich and poor becoming further apart spatially and socially and to the middle class hollowing out. Other scholars challenged the role of globalisation in shaping socio-spatial structures. They contended that increasing inequalities due to globalisation may have an effect on urban areas, but that this discourse overstates the importance of such macro processes (Marcuse & van Kempen, 2000; van Kempen, 2007). In their view, urban-development processes, historical circumstances and contextual factors may still be more influential in shaping the socio-spatial structure.

The way socio-spatial divisions are produced and intensified is complex and hard to resolve in empirical research. The specificity of context and circumstances plays an important role in the struggle to fully understand the dynamics of socio-spatial structures. But more importantly, the literature to date has failed to address this complexity because the relative contributions of two generators of socio-spatial change, *increasing inequality* and *urban-development processes*, have not been considered separately. Consequently, the extent to which they distinctly affect urban socio-spatial divisions and how, is obscured. It is straightforward to envisage the effect of increasing inequality on the urban socio-spatial structure. Increasing inequalities intensify existent socio-spatial disparities; they draw well-off neighbourhoods of the city further apart from poorer neighbourhoods. Processes of urban development have a more ambiguous effect. These processes are related to social dynamics, the aging of the housing stock, metropolitan expansion, planning and policies. They change the relative attractiveness of neighbourhoods, and make them move upward or downward in relative socioeconomic positions.

This paper will examine the roles of increasing inequality and urban-development processes in reshaping the socio-spatial structure, using the Tel-Aviv metropolitan area in Israel as a case study. This case study is specifically interesting due to a long-lasting north-south socioeconomic divide. The divide originally stemmed from the ethno-national conflict that accompanied the development of Tel-Aviv as a Jewish suburb of the old Arab city of Jaffa, but evolved also due to socioeconomic disparities among Jewish ethnic groups. As in many other places, Israel's integration into the global economy came with significant increases in inequality. At the same time, the Tel-Aviv metropolitan area went through a period of extensive urbanisation and expansion. We seek to investigate how, and to what extent each of these processes distinctly affected the existent socio-spatial divide in Tel Aviv.

In this paper, we take advantage of a recent methodological application in the context of neighbourhood change which can offer insight into the two different factors that generate changes among neighbourhoods and the socio-spatial structure. This method was introduced by Van Kerm (2004) in the context of income mobility, and applied to neighbourhood change by Modai-Snir and van Ham (2017). Our approach is based on examining changes in the absolute average incomes of metropolitan neighbourhoods through the research period. We distinguish between the contributions of two different factors of change to the total amount of change observed: The one is the changes in neighbourhoods' socioeconomic urban-relative positions, which we relate to urban processes. The other is the changes in neighbourhoods absolute socioeconomic conditions, regardless of positional changes, due to the increasing inequality among urban neighbourhoods. We quantify the amount of change related to each factor using a mobility measure, and analyse patterns of socio-spatial change by disaggregating factor contributions according to spatial classifications that typify the existent divide and its progression.

#### **Background**

The dynamics of socio-spatial structures

The socio-spatial structure of cities and metropolitan areas changes over time. One approach in analysing these dynamics focuses on how individual neighbourhoods across the urban area change, in terms of socioeconomic positions [for example, Hulchanski (2010)]. An investigation of the spatial patterning of socioeconomic change among neighbourhoods uncovers the aggregate change in the urban socio-spatial structure.

Throughout the history of modern urbanism, the literature has documented typical patterns of neighbourhood change, which occurred across metropolitan areas and countries. During the second half of the twentieth century we have seen the decline of North-American inner-city neighbourhoods due to the increasing attractiveness of suburbs (Wilson, 1987); In many European cities deprived neighbourhoods emerged in suburbs due to the development of large affordable housing estates (Hohenberg & Lees, 1995; Kesteloot, 2005). Towards the end of the century, many inner cities became popular again and went through gentrification processes that generated socioeconomic increases (e.g. Zukin, 1987). In some places the regained attractiveness of inner cities led to the creation of extreme concentrations of wealth (McFarlane, 2006). In such cities, the interest of the affluent in city-centre living pushed out lower-income households, and so there is growing evidence on the outward dispersion of poverty from city cores (Cooke & Marchant, 2006; Hochstenbach & Musterd, 2017; Hulchanski, 2010; Jargowsky, 2013; Lee & Leigh, 2007). At the same time, many urban areas have experienced increases in the numbers of high poverty neighbourhoods (Hulchanski, 2010; Quillian, 1999) and decreases in those of middle income neighbourhoods (Booza, Cutsinger, & Galster, 2006; Hulchanski, 2010; Wei & Knox, 2014). Altogether, two types of change processes in the socio-spatial structure can be distinguished: Changes in the metropolitan distribution of neighbourhood socioeconomic characteristics, and changes in the way socioeconomic groups are spread out across metropolitan space. The former are related to increasing inequality within urban areas due to economic restructuring that occurs beyond the urban level. The latter are related to urban processes that change the attractiveness of places relative to each other. The next two sections provide a more detailed explanation of the two types of processes.

How increasing inequality affects neighbourhoods and urban socio-spatial structures

Increasing inequality affects urban areas by changing their income distributions. This follows from the change in incomes of those living in the urban area but also from the change in characteristics of those leaving and entering the urban area.

During several decades, globalization processes intensified economic competition and the spatial concentration of economic activities in large agglomerations, which resulted in increased inter- and intra- regional disparities (Krugman, 1999). The urban low-income class expanded due to labour-market restructuring and global immigration flows, and the high-income class became richer, profiting from the economic restructuring process; these trends were particularly evident in global cities (Sassen, 1991; Soja, 2000). At the same time, reduced government intervention and weakening of the welfare state have also contributed to increasing urban inequalities (Soja, 2000; van der Wusten & Musterd, 1998). The global era has become identified with rising inequality up to extreme levels, resulting in continuously growing urban inequality and segregation (Bischoff & Reardon, 2013; Fry & Taylor, 2012; Glaeser, Resseger, & Tobio, 2009; Marcińczak, Musterd, van Ham, & Tammaru, 2015), although these consequences vary across different welfare regimes (Tammaru, Marcińczak, Van Ham, & Musterd, 2015; van der Wusten & Musterd, 1998).

Increasing individual-level inequality has affected the socioeconomic distribution of neighbourhoods in urban areas. Booza, Custinger & Galster (2006) claimed that the decline in the proportion of middle-income neighbourhoods in the US corresponded to a similar decline in proportions of middle-income families in the overall population. Such decline was also evident in Toronto, coupled with an extreme increase in the number of low-income neighbourhoods (Hulchanski, 2010). The link between change in the distribution of individual incomes and change in that of neighbourhood average incomes is straightforward. If there are more low-income people in an urban area there will have to be more low-income neighbourhoods to accommodate them; if there are less middle income people, the number of middle income neighbourhoods will shrink to reflect that proportional decrease. This distributional trend implies that to some extent, many middle-income neighbourhoods are likely to decline or increase just because there are no longer enough middle-income households to accommodate, and low- and high- income households gradually take their place. Apart from changes in the proportions of low- middle- and high-income neighbourhoods, increasing inequality can draw these different neighbourhood positions further apart. The increasing affluence of the richest strata has been found to translate to a similar pattern at the neighbourhood level, with the richest neighbourhoods becoming richer than before and the poorest ones stagnating (Chen, Myles, & Picot, 2012).

Increasing proportions of high- and low- income groups (on the expense of middle-income), and increasing social disparities between them in absolute terms, reflect a process of polarization (Hamnett, 2001). The polarization process is likely to deepen urban socio-spatial

divisions in two ways: the proportions of low- and high-income neighbourhoods can increase in the poorer and better-off parts of the city, respectively. Also, the social distance between these two parts, in absolute terms, can become more extreme.

Urban processes: what affects the intra-urban locations of income groups

Urban processes affect the locations of different income groups within the city or metropolitan area, by changing the attractiveness of neighbourhoods relative to each other. Primarily, the local housing market shapes the spatial distribution of income groups through the differentiation of land and housing values across neighbourhoods. This differentiation reflects disparities in housing quality, housing tenure, accessibility, amenities, public services, and local population composition [for a review see Rosenthal & Ross (2015)], Changes in neighbourhood attributes can drive upward or downward socioeconomic change. A prominent example is the deterioration of housing quality as it ages. The decline in quality is associated with the departure of high-income households and the filtering of housing to lower-income ones (Muth, 1973; Rosenthal, 2008). At the other end of this decline process there is regeneration and socioeconomic increase, when decayed neighbourhoods are identified as investment opportunities. Neighbourhoods often decline and increase in sync, because their housing stocks are usually developed at the same time. Due to the development of urban areas from the core outwards, neighbourhoods' matched transitions are likely to take a corresponding concentric pattern (Brueckner & Rosenthal, 2009). Other neighbourhood features can also change over time, and drive change in their relative attractiveness. Accessibility can change if, for example, new transportation infrastructure is introduced. Amenities and public services can improve and increase the socioeconomic status of neighbourhoods; for example through the implementation of urban regeneration projects (Van Criekingen & Decroly, 2003), or through environmental improvements (Banzhaf & Walsh, 2008). By the same token, levels of amenities and services can decline and give way to socioeconomic decline. Planning and policies intervene in the housing market in many other ways that can influence socioeconomic makeups. For example, by directing the development of social and affordable housing to specific neighbourhoods. Also the devising of plans and policies that limit the local housing supply can generate increases in housing prices (Dawkins & Nelson, 2002; Glaeser & Gyourko, 2003), and consequently neighbourhood socioeconomic statuses.

Finally, housing markets are dominated by social dynamics that have an important role in producing and reinforcing socio-spatial divides. The preference of people for living among people similar to themselves generates sorting on the basis of socioeconomic status and ethnic origin (which is often correlated with status), as demonstrated in Schelling's seminal segregation model (1971) and in various empirical analyses (e.g. Bruch & Mare, 2006; Clark, 1991; Hedman, van Ham, & Manley, 2011). The reinforcing nature of these dynamics can accelerate neighbourhood socioeconomic changes or cause status persistence (Rosenthal, 2008; Rosenthal & Ross, 2015).

To summarize, processes that operate at the urban level generate changes in the map of relative attractiveness of neighbourhoods. As a result, neighbourhoods can move upwards and

downwards in their socioeconomic positions relative to other neighbourhoods in the urban area. Changes in neighbourhood relative socioeconomic positions are likely to follow spatial patterns that correspond to urban development, but many influences can distort this pattern. Increasing inequality can change neighbourhoods absolute incomes, regardless of any positional change they experience due to urban processes.

#### Metropolitan Tel-Aviv: A restructuring polarized metropolis

The Tel-Aviv Metropolitan Area (TMA) is the financial and cultural centre of Israel, which by 2008 contained about 43% (3.2 million) of Israel's total population. According to the Israeli Central Bureau of Statistics' (CBS) delineations, it stretches between the 'Hefer Valley' regional council in the north (bordering the city of Netanya) and the city of Ashdod in the south (Figure 1). In the east-west axis it stretches from the Mediterranean seashore to the 'Green line' (pre-1967 border). The TMA includes 30 cities and towns, and 183 rural settlements.

The metropolitan core is the city of Tel Aviv-Yafo. Tel-Aviv was established in 1909 as a Jewish suburb of the historical Arab city of Jaffa (Yafo). Since its establishment, ethnonational tensions between The Jewish and Arab populations have driven a wedge between Jaffa and Tel-Aviv, which has also developed along ethnic and class divisions among the Jewish population. Immigrants from eastern and central Europe (*Ashkenazi* origin) who settled in northern Tel-Aviv were mostly middle-income; poorer immigrants from Africa and the middle-east (*Mizrahi* origin) settled in Jaffa and its surrounding poor neighbourhoods (Golan, 2002; Helman, 2010). The old railroad to Jerusalem turned into a symbolic border between the impoverished south and the affluent north (Margalit & Vertes, 2015). Jaffa was united with the city of Tel-Aviv in 1950, after the depopulation of most of its Arab residents during the 1948 war (Golan, 2002). Low-income Jewish refugees were housed in former Arab areas (Golan, 2002), and socio-spatial divisions continued to deepen despite the unification.

Planning initiatives exacerbated the north-south divide by imposing divergent schemes and land-uses; the north has been planned as a residential 'garden city', whereas the south has been designated mixes of industrial and residential uses (Golan, 2010; Marom, 2014). Unbalanced planning and resource allocation undermined the few attempts to address urban inequality (Margalit & Vertes, 2015). Developments with negative environmental impact such as large public-transport stations, were also located in the south, further compromising living conditions in adjacent residential areas (Cohen & Margalit, 2015). New modern neighbourhoods continuously expanded the city to the north due to the abundance of developable land(Cohen & Margalit, 2015).

The polarization between the northern and southern parts of the city expands to the metropolitan scale (Hasson & Choshen, 2003). In part, the divide was sustained by historical settlement patterns beyond the city boundaries and the continuous association between ethnicity (*Mizrahi* vs. *Ashkenazi*) and socioeconomic status, which hardly diminished over time (Hasson & Choshen, 2003; Omer, 2010). More recent international migration has also influenced the metropolitan socio-spatial structure. During the 1990's the metropolitan area has received a large share of immigrants of Jewish origin from the Former Soviet Union.

Immigrants tended to first settle down in the southern parts of the core and the inner belt, but their spatial distribution gradually shifted to large cities at the metropolitan fringe, with a prominent concentration in the city of Ashdod in the metropolitan south<sup>1</sup>. Also during the 1990's, there has been a substantial inflow of legal and illegal labour migrants in Israel, followed by asylum seekers in the 2000's. Many of them have settled down in deteriorated southern neighbourhoods of Tel-Aviv, exacerbating their already poor conditions (Cohen & Margalit, 2015).

Since the 1980's, the TMA has rapidly expanded outwards following the decline of agriculture as a dominant activity in the rural fringe and the removal of barriers in the conversion of agricultural lands to residential use (Bittner & Sofer, 2013; Razin, 1996). The extensive development of the high-tech industry in the TMA since the 1990's and the consequent concentration of financial and administrative functions in its core led to Tel-Aviv's emerging status as a world city (Kipnis, 2004). The concentration of high-technology firms in the metropolitan north attracted knowledge workers (Frenkel, Bendit, & Kaplan, 2013), adding to the relative advantage of the north. The integration with the global economy fuelled economic inequality and polarization in Israel. During the period 1995-2008, the Gini index of income inequality has increased by 9.8% <sup>2</sup>. Income residential sorting in the TMA has intensified during that period, increasing the segregation of the most affluent (Modai-Snir & Plaut, 2015).

This background reveals a combination of historical circumstances, urban processes and macroeconomic processes that shaped and reproduced the north-south divide through decades. Within the prevalent research approach in neighbourhood change research, the observed change reflects the joint effect of urban processes and increasing inequality, so their relative importance is unknown. In order to reveal their distinctive effects, they have to be considered separately. In this paper we aim at distinguishing between the effects of increasing inequality and urban processes on neighbourhoods and on the urban socio-spatial structure. We seek to understand to what extent and how they interacted in reshaping the existent divide, as illustrated at the starting point of the study.

#### **Data**

This paper investigates dynamics of the metropolitan socio-spatial structure through examining patterns of socioeconomic change among all metropolitan neighbourhoods. We use Israeli census data from the years 1995 and 2008, which were aggregated to the level of census tracts by the Israeli Central Bureau of Statistics (CBS). Census tracts are used as close approximations of neighbourhoods, in both urban and non-urban localities. Tract's per-capita gross income (referred to hereafter as neighbourhood average income), expressed in 2008 ILS, serves as an indicator of neighbourhood socioeconomic status; the variable was

-

CBS publication No. 1271 (2006), retrieved at 28.7.14 from http://www.cbs.gov.il/www/publications/migration\_ussr01/pdf/mavo\_02.pdf

based on disposable income, after taxes and transfer. OECD data, retrieved from http://www.oecd.org/statistics/

computed on the basis of each tract's workforce population whose monthly income exceeded 100 ILS, including all employment statuses. Income data in 1995 census were collected from a 20% sample using a mandatory long form. The 2008 census data were collected for the whole population from administrative sources. It is important to note that our data only relates to the employed population. In addition, undocumented population, such as illegal immigrants and foreign workers are not included in census data.

Metropolitan boundaries correspond to the definitions of the CBS from 1995 which apply to both censuses, including the division to belts and sections (figure 1). The CBS defined the 'core' as a unified area in relation to the division to sections (figure 1, lower left panel), but we distinguish between the northern and southern parts of the core. That distinction traces the route of the old railway to Jerusalem (that is no longer in use since 1949), which can be identified as a borderline between the richer and poorer parts of the core (Figure 2, right panel). Analyses that refer to the north and south sections include the respective parts of the core.

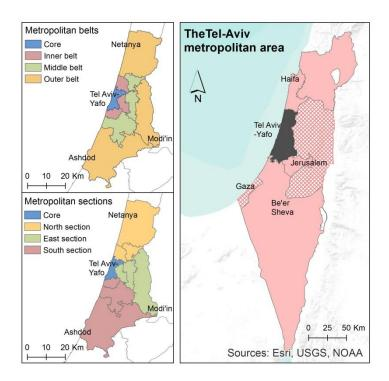


Figure 1 The Tel-Aviv metropolitan area: location (right panel) and divisions to belts (upper left panel) and sections (lower left panel) according to CBS

To analyse socioeconomic change among neighbourhoods, their boundaries should be consistent over time. In our data some census tract boundaries changed between the two censuses. In order to ensure spatial consistency we merged contiguous tracts where necessary. Non-residential tracts, tracts that comprised large shares of people living in residential institutions, and a few tracts with missing data were excluded from the analysis. Thirty tracts were built after 1995 and were missing 1995 attribute values. Of these tracts, five were entire localities for which yearly average income data was available from the National Insurance Institute. We used these data to estimate hypothetical 1995 values for the five respective

tracts; the first average income observation and the 2008 observation were used to compute the neighbourhood income growth rate, which was then inflated to represent a hypothetical income growth rate for the whole research period. The rest of new tracts were excluded from the analysis. In total, 869 tracts are included, of which 351 (40.4%) tracts are located in the southern section, 312 (35.9%) in the northern, and 206 (23.7%) in the eastern.

#### Method

The prevalent approach in neighbourhood change research measures neighbourhood change based on neighbourhood incomes relative to the average of all metropolitan neighbourhoods' incomes. This measure eliminates the effect of overall income growth or decline in a metropolitan area, such that it focuses on its internal social organization. However, the observed change, when using relative measures, incorporates the change generated by both increasing inequality and urban-development processes (Modai-Snir & van Ham, 2017). In order to show how these two factors separately affected metropolitan neighbourhoods, we need to quantitatively distinguish between them.

We use a method that was presented by Van Kerm (2004) in the context of income mobility, which has been recently applied in the context of neighbourhood change (Modai-Snir & van Ham, 2017). The method quantifies the contributions of three factors to the total change in neighbourhood absolute incomes: (1) the exchange of relative positions within the distribution, which is related to urban processes (2) the changing dispersion of the distribution, which is related to increasing inequality and (3) the overall growth or decline of incomes among all neighbourhoods in the metropolitan area. In the context of this paper, we are only interested in the first two factors, because those are the factors related to socio-spatial disparities within the metropolitan area. The third factor refers to a uniform spread of income increases, therefore it does not affect the internal socio-spatial organization. The method is based on the construction of counterfactual neighbourhood income vectors, each reflecting how the array of neighbourhood incomes would look like if only one specific factor had an effect. The first vector, which demonstrates the isolated effect of positional exchanges, is constructed by ordering the observed vector of initial neighbourhood incomes according to the rank orders of the vector of final incomes. The 'inequality' counterfactual vector applies the Lorenz curve of the vector of final incomes to the vector of initial incomes [See more detailed explanations in Van Kerm (2004)].

Then, the amount of change associated with the transition between the initial vector and each counterfactual vector is computed using a mobility measure that was proposed by Fields & Ok (1999):

$$C(x,y) = \sum_{i=1}^{n} |\log y_i - \log x_i|$$

where  $y_i$  and  $x_i$  refer to the incomes of neighbourhood i at a time t+1 and time t, respectively. Because the measure aggregates individual units' contributions, sub-group

contributions might as well be aggregated to indicate the impact of each factor on different neighbourhood groups (in that case the measure is used without the absolute-value notation). The measures reflecting the contribution of each factor are not additive, but represent the relative size of each effect.<sup>3</sup>

#### Results

*Increasing north-south disparities and polarization* 

Our analysis focuses on how socioeconomic changes across the whole array of metropolitan neighbourhoods shaped the metropolitan socio-spatial structure, and how urban processes and increasing inequality distinctly contributed to these changes. First, we examine the disparities between northern and southern neighbourhoods in 1995, the starting point of the study (Table 1). In total, neighbourhood incomes in the north were 22% higher than in the south. But north-south disparities diminished outward from the core: in the core, northern neighbourhoods had 85% higher incomes than southern ones whereas in the inner and middle belts they had 54% and 18% higher incomes, respectively. In the outer belt southern neighbourhoods had slightly higher incomes (insignificant at the 0.05 level) than northern ones. The figures for neighbourhoods in the eastern metropolitan section lie in between those of the north and south sections.

		East	North	South	Total
Core	Average income 1995		9,950a	5,389 <sub>b</sub>	8,291
	Average income growth	27.5% <sub>a</sub>	27.9% <sub>a</sub>	27.7%	
Inner	Average income 1995	7,967 <sub>a</sub>	11,146 <sub>b</sub>	7,246a	8,219
	Average income growth 16.2%		26.3% <sub>b</sub>	8.6% <sub>c</sub>	14.9%
Middle	Average income 1995	8,576 <sub>a,b</sub>	9,396 <sub>a</sub>	7,958 <sub>b</sub>	8,449
	Average income growth 22.8%a		37.8% <sub>b</sub>	14.4% <sub>a</sub>	22.0%
Outer	Average income 1995	8,269 <sub>a</sub>	7,516 <sub>a</sub>	7,733 <sub>a</sub>	7,730
	Average income growth	42.1% <sub>a</sub>	41.1% <sub>a</sub>	29.5% <sub>a</sub>	37.3%
Tatal	Average income 1995	8,209	8,970	7,340	8,131
Total	Average income growth	24.5%	34.9%	19.2%	26.1%

Table 1 Average neighbourhood incomes in 1995 (ILS) and average growth in neighbourhood incomes through 1995-2008 in metropolitan belts and sections\*.

\_

The spatial polarization is evident in maps that show how neighbourhood average incomes (quintiles) were spread in 1995. At the level of the whole TMA (Figure 2 left panel), clusters of affluent tracts are prominent in the north, especially in the core, and in inner and middle belts (where they represent independent municipalities). The south appears to be more

<sup>\*</sup>Values in the same row not sharing the same subscript are significantly different at p<0.05.

<sup>&</sup>lt;sup>3</sup> Van Kerm (2004) explains that in order to derive additive contributions one should also apply the Shapley decomposition (shorrocks, 1999) to average the effect of applying different elimination sequences of factor-associated change from the total change; this procedure, however, should be applied with the total change summed-up for all units, and including the effect of the 'growth' factor. As we focus on the exchange and inequality factors alone, and on groups of neighbourhood that are affected by them, we do not apply it.

diverse, with higher prevalence of low-income areas. A striking pattern of spatial polarization is in the metropolitan core, the city of Tel Aviv-Jaffa (Figure 2 right panel), with a prominent divide between the middle/ high-income north and poor south, stretching along the foregone railway. The eastern section is also quite differentiated by income levels, but does not follow the north-south pattern of divergence.

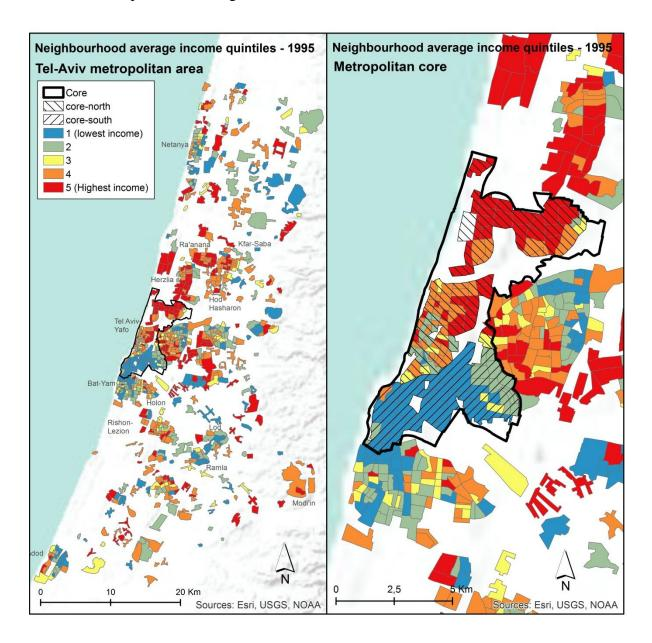


Figure 2 The spatial distribution of neighbourhood average incomes (in quintiles) in the Tel-Aviv metropolitan area (left panel) and in the metropolitan core (right panel)

By 2008, all metropolitan neighbourhoods experienced income increases by an average of 26.1%; northern neighbourhoods, however, experienced the highest average increase of 34.9% compared to 19.2% of the southern neighbourhoods (Table 1). Consequently, the average 2008 income gap was 17 points higher than that of 1995. Average increases among eastern neighbourhoods were lying in between those of northern and southern neighbourhoods. The north-south divergence in income increases has expanded outward from

the core, with a negligent, insignificant difference in the core itself, and 17.7, 23.4, and 11.6 points differences in the inner, middle and outer belts respectively. Average increases for the core and outer belt in whole exceeded significantly those of the inner and middle belts, indicating patterns of suburbanization towards the rural outer belt, in parallel with gentrification in core neighbourhoods.

Our data suggests that the TMA has become more polarized during the research period. Controlling for the overall increase in incomes, it appears that average incomes of the lowerincome (deciles 1-5) neighbourhoods decreased by 2-5%, whereas those of the higher-income ones (deciles 7-10) increased by 2-5%. If we apply absolute cut-offs that define the two lowest and two highest income deciles in 1995 to the distribution of 2008 neighbourhood incomes, we see that the number of neighbourhoods belonging to the low-income classification increased from 174 to 211, and those which belong to the high-income classification increased from 174 to 205. The increasing proportions of these ends were on the expense of the contracting middle income range. Breaking down these figures by metropolitan section reveals a substantial escalation in the north-south polarization. The net increase of 31 'high-income' neighbourhoods is combined of 29 northern neighbourhoods and 8 eastern neighbourhoods which were added to that classification and 6 southern neighbourhoods which were excluded from it. The net increase of 37 low-income neighbourhoods includes 29 southern neighbourhoods and 15 eastern which were added to that category, and 7 northern which were excluded from it. These findings highlight the strong north-south pattern of the polarization process.

The roles of urban processes and increasing inequality in driving north-south polarization. In this part of the analysis we computed the contributions of two different factors: The exchange of relative positions among metropolitan neighbourhoods, and the increase in inequality among them (Table 2). It is important to note that the components of change do not sum up to the total change but they do reflect the relative importance (see methods section). The effect of positional exchanges was more important than increasing inequality in deepening the north-south divide. The average change due to positional exchanges for all neighbourhoods is 0 due to its zero-sum nature; increases in relative positions are associated with decreases elsewhere. On average, neighbourhoods in the north increased their positions and those in the south decreased, but there is large variation among neighbourhoods within each section. The 'inequality' factor indicates that increasing disparities among neighbourhoods within the metropolitan area did have an effect on the north-south polarization, but also here, the variation within sections is considerable.

		East	North	South	Total
Change due to positional evolunges	Mean	-0.01	0.06	-0.05	0.00
Change due to positional exchanges	STD	0.23	0.25	0.26	0.25
Change due to increasing inequality	Mean	-0.01	0.00	-0.02	-0.01
Change due to increasing inequality	STD	0.04	0.05	0.04	0.04

**Table 2** Average neighbourhood income change in metropolitan section associated with each contributing factor.

The previous section showed that north-south polarization followed a concentric spatial pattern related to the outward expansion of the metropolitan area. Therefore we also examined how northern and southern neighbourhoods were affected by the two factors of change in each belt (Table 3). As we move outward from the core, disparities in positional changes between northern and southern neighbourhoods increase. In the core, southern neighbourhoods increased, on average, their positions more than northern (difference not statistically significant). This finding indicates that the poor southern core went through gentrification processes. In the inner belt, northern neighbourhoods did not increase in positions substantially but southern ones experienced decreases. The gap is more significant in the middle belt; northern neighbourhoods experienced important positional upgrades whereas southern ones moved downwards. In the outer belt, northern neighbourhoods gained the most in terms of positional change and southern ones stagnated.

		East	North	South	Total
		Mean	Mean	Mean	Mean
	Core		.01 <sub>a</sub>	.05 <sub>a</sub>	0.03
Change due to positional exchanges	Inner	05 <sub>a,b</sub>	.01 <sub>a</sub>	11 <sub>b</sub>	-0.06
change due to positional exchanges	Middle	dle01 <sub>a,b</sub> .07 <sub>a</sub> 08 <sub>b</sub> -0.		-0.03	
	Outer	.09 <sub>a</sub>	.09 <sub>a</sub>	.00 <sub>a</sub>	0.06
	Core		$.00_{a}$	04 <sub>b</sub>	-0.01
Change due to increasing increality		01 <sub>a</sub>	$.01_{b}$	03 <sub>a</sub>	-0.02
Change due to increasing inequality	Middle	01 <sub>a</sub>	01 <sub>a</sub> .01 <sub>b</sub> 02 <sub>a</sub>	02 <sub>a</sub>	-0.01
	Outer	.01a	01 <sub>b</sub>	01 <sub>a,b</sub>	-0.01

Table 3 Average neighbourhood income change in metropolitan belts and sections due to positional exchanges and increasing inequality among metropolitan neighbourhoods\*.

The 'inequality' factor affected north-south disparities in an opposite manner. Its diverging effect was greatest in the core and diminished outward. The effect of inequality on neighbourhoods is tied to their location in the income distribution. When income inequality increases, low-income neighbourhoods typically decrease and high-income ones increase, and this exact pattern is demonstrated in our data (Figure 3). The effect of inequality follows the uneven spatial distribution of neighbourhood positions at the initial period. The negative effect of increasing inequality was more pronounced in the south which hosted 58.6% of neighbourhoods of the lowest income quintile (compared to 21.8% in the north), whereas the positive effect was more pronounced in the north which hosted 51.7% of neighbourhoods of the highest income-quintile (compared to only 23.6% in the south). Given that existent disparities at the starting point (1995) were diminishing outwards, the effect of increasing inequality followed the same direction.

The figures in Table 3, however should be interpreted with some caution. The effect of inequality is not tied to places but to the positions they occupy within the metropolitan distribution of neighbourhoods. As specific neighbourhoods change their positions over time, assigning place-specific contributions to the inequality factor is not completely accurate. The

<sup>\*</sup>Values in the same row not sharing the same subscript are significantly different at p<0.05.

contribution of inequality to a neighbourhood follows from the position it held at the initial time-point, 1995. In case of important exchanges of positions during the research period, the results can over- or underestimate the effect of inequality on neighbourhoods in specific places (such as the north or south sections). For example, the rural places in the northern outer belt increased their positions substantially. Therefore, the overall effect of inequality through the research period is overestimated because it doesn't take into account changes in relative positions that occurred over time. Usually, however, extreme position exchanges are rare, especially over a period of around one decade which is considered short in the context of neighbourhood change. Taking this reservation into account, it would be accurate to say that the most important effect of inequality is in low-income places that did not substantially improve their relative positions, such as those in the inner and middle belt.

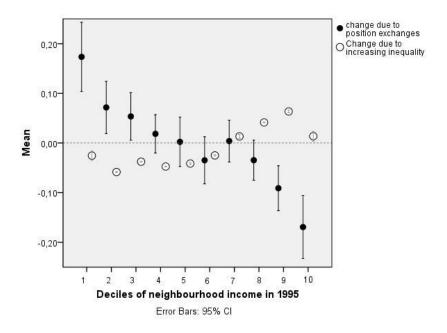


Figure 3 The effect of two different factors of change (positional exchanges and increasing inequality) on neighbourhoods across the metropolitan distribution of neighbourhood incomes

As for positional exchanges, there is a negative association between neighbourhoods' initial socioeconomic positions, and the socioeconomic change they experienced (Figure 3). typically, high-income neighbourhoods decrease and low-income increase, as expected due to processes of housing filtering (Rosenthal, 2008) and due to ceiling and floor effects. However, metropolitan sections show divergent patterns of positional changes within income groups (Table 4). Low-income neighbourhoods in the north were more likely to increase and less likely to decrease than in the south; among increasing low-income neighbourhoods those in the north improved their average positions much more and among decreasing ones those in the south did much worse (Table 4). High-income neighbourhoods in the north were less likely to decrease than those in the south, and also showed lower average decreases. Middle-income neighbourhoods in the north were more likely to increase, while those in the south were more likely to decrease.

			Decreasing neighbourhoods		Increasing neighbourhoods	ì	Total		
			Mean positional change	N %	Mean positional change	N %	Mean positional change	N %	
Highest	income	North	-0.20	64.4%	0.12	35.6%	-0.09	100.0%	
quintile		South	-0.36	92.7%	0.28	7.3%	-0.31	100.0%	
Lowest quintile	income	North	-0.03	18.4%	0.38	81.6%	0.31	100.0%	
		South	-0.12	43.1%	0.22	56.9%	0.07	100.0%	
Middle quintiles	income	North	-0.13	37.5%	0.19	62.5%	0.07	100.0%	
		South	-0.16	62.5%	0.13	37.5%	-0.05	100.0%	

Table 4 Positional changes in northern and southern neighbourhoods according to income level: the proportion of increasing and decreasing neighbourhoods and the mean positional change\*.

<sup>\*</sup>all means and proportions for north and south categories of each cell are significantly different at p<0.05.

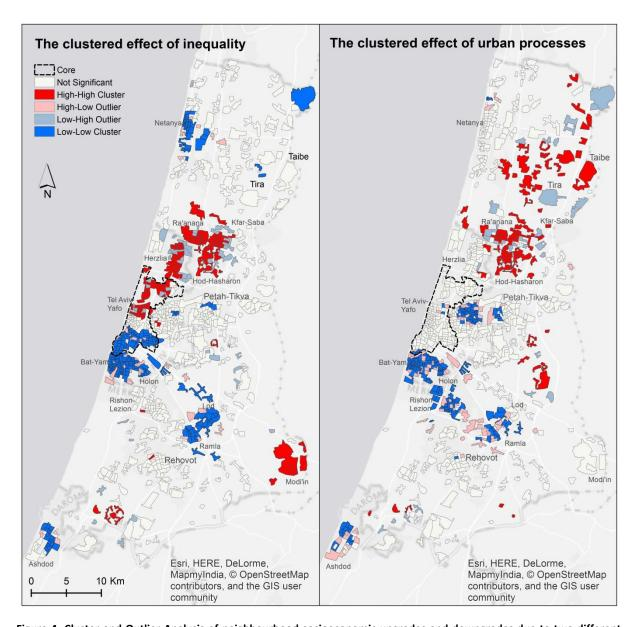


Figure 4 Cluster and Outlier Analysis of neighbourhood socioeconomic upgrades and downgrades due to two different factors

To get the full picture of how socioeconomic changes due to the different factors were spatially structured, we performed a Cluster and Outlier analysis. The analysis uses the Anselin Local Moran's I statistic to identify upgrading tracts that are located amidst other upgrading tracts (high-high) and downgrading tracts that are surrounded by other downgrading tracts (low-low). It also identifies spatial outliers: upgrading tracts amidst downgrading clusters (high-low) and vice versa (low-high). The analysis reveals how upward and downward change due to both factors were prominently clustered in the north and south respectively (Figure 4), with very few exceptions to this pattern. But it also reveals spatial nuances of these effects. Among them, is the containment of the inequality effect in areas closer to the core, which reproduces the prevailing divisions as of 1995. In contrast, there is the spreading outwards of upward positional change in the north. Such outward spread of upgrading, however, has not occurred in the south. Another insight that can be gained from mapping clusters and outliers is the way whole cities are affected quite homogeneously by either factors of change. This ascertains that municipal borders are extremely important in the process of neighbourhood change and mostly all neighbourhoods of a municipality upgrade or downgrade in sync. Outliers are predominantly located at the outskirts of cities, implying that spatial contingency might play an important role in these synchronized ups and downs, and not only the affiliation of neighbourhoods with municipalities.

#### **Discussion**

This paper examines how the evolution of the socio-spatial structure in the context of an existent historical divide is influenced by two different factors: increasing inequality and urban-development processes. By empirically distinguishing between these two different factors, this paper provides an additional step forward in understanding the complexity in intensifying socio-spatial divisions. The paper focuses on the metropolitan area of Tel-Aviv, Israel, which is characterized by a historical north-south socioeconomic divide. During the research period (1995-2008) there was a substantial increase in national inequality following Israel's integration in the global economy. At the same time, Tel-Aviv metropolitan area went through a period of extensive development. The analysis is based on a recent methodological application in the context of neighbourhood change which can offer insight into the two different factors that generate changes among neighbourhoods and the socio-spatial structure. This method was introduced by Van Kerm (2004) in the context of income mobility, and applied to neighbourhood change by Modai-Snir and van Ham (2017).

Initially, findings describe the changes in the socio-spatial structure that have occurred during the research period with specific relation to the north-south divide. The much greater average increase in incomes among northern neighbourhoods (34.9% compared to 19.2% in southern neighbourhood's) intensified the disparities between the north and south. While at the outset disparities between north and south were largest in the core and diminished outwards, the disparities in income increases were negligent in the core and increased outwards This pattern indicates the spreading out of the intense disparities existent in the core. The analysis further

points to a spatial polarization process through which the north section absorbed the increase in high-income neighbourhoods and the south - the increase in low-income neighbourhoods.

Overall, the effect of positional exchanges (related to urban-level processes) is larger than that of increasing inequality, but in specific places they can be comparable in size. The two processes have distinct spatial patterns: The average effect of increasing inequalities on intensifying north-south disparities was largest in the core and diminished outwards. This pattern stems from the fact that increasing inequality affects neighbourhoods based on their starting positions. So, the effect of increasing inequality simply replicates the spatial pattern of disparities at the starting point. This exemplifies how historical circumstances serve as a springboard for contemporary inequality-related disparities. Urban-level processes (which drive positional exchanges) affected the north-south divide differently; In the core they seemed to decrease disparities among northern and southern neighbourhoods, and moving outward from the core they increasingly intensified disparities.

The pattern of positional exchanges points to a 'rural renaissance'; neighbourhoods in the outer belt have gained, on average, the largest increases in socioeconomic positions. The second winner is the core, whose neighbourhoods also gained positional increases, indicating a process of gentrification, in correspondence with theory and empirical evidence (e.g. Brueckner & Rosenthal, 2009; Zukin, 1987). Neighbourhoods in the inner belt were doing the worst, signifying that they suffered the largest losses of attractiveness, and hence they grew to cater for lower income groups than before. This replicates findings from studies in different metropolitan areas, that emphasized the recent decline of inner suburbs (e.g. Lee & Leigh, 2007). Overall, the concentric pattern of increases and decreases corresponds to the literature, but in the context of the prominent divide in the Tel-Aviv metropolitan area this pattern is distorted. In the north section, the inferiority of the inner belt is expressed as an average stagnation in positions, whereas in the south it is marked by the largest decreases in positions. The primacy of the outer belt is marked by the largest average increases of neighbourhoods in the north, and stagnation in the south. In the core, gentrification seems to be more important in the south, which can be explained by the attractiveness of the most depreciated places for investment. To summarize, the process of urban expansion is concentric but asymmetric because the attractiveness of the northern part is extremely persistent. It causes the reproduction of historical patterns outwards, in the course of urban development and expansion.

As noted, the effects of urban processes and increasing inequality differ by their spatial distributions. This points to the complex interactions between them in producing a 'joint effect. If we focus on the core, for example, the figures imply that the north-south convergence that was driven by urban level processes was, on average, offset by the divergent effect of increasing inequality. Therefore, the apparent stability in disparities between northern and southern core neighbourhoods covers two active opposing forces that eliminated each other. Without increasing inequality, the southern core could have decreased the gap from the northern core. In the inner and middle belts, both processes had a divergent effect. In these belts, the effect of increasing inequality was smaller in size but not negligent. So, with regard to these belts it can be concluded that increasing inequality exacerbated the decline

they experienced as part of the urban-development phase. Overall this study indicates that both urban processes and increasing inequality have had an important effect in intensifying the socio-spatial divide, but they operated in different ways. Their interaction with the historical socio-spatial context had a critical role in transforming the urban social landscape.

#### Acknowledgements

This project has received funding from the European Union's Horizon 2020 research and innovation programme under the Marie Sklodowska-Curie grant agreement No. 702649; and from the European Research Council under the European Union's Seventh Framework Programme (FP/2007-2013) / ERC [Grant agreement No. 615159] (ERC Consolidator Grant DEPRIVEDHOODS, Socio-spatial inequality, deprived neighbourhoods, and neighbourhood effects).



*Disclaimer:* This paper reflects the authors' view and the Commission is not responsible for any use that may be made of the information it contains.

#### References

- Banzhaf, H. S., & Walsh, R. P. (2008). Do People Vote with Their Feet? An Empirical Test of Tiebout's Mechanism. *American Economic Review*, 98(3), 843–863. http://doi.org/10.1257/aer.98.3.843
- Bischoff, K., & Reardon, S. F. (2013). Residential segregation by income, 1970-2009. In J. R. Logan (Ed.), *Diversity and disparities*. New York, NY: Russel Sage Foundation.
- Bittner, C., & Sofer, M. (2013). Land use changes in the rural-urban fringe: An Israeli case study. *Land Use Policy*, *33*, 11–19. http://doi.org/10.1016/j.landusepol.2012.11.013
- Booza, J., Cutsinger, J., & Galster, G. (2006). Where Did They Go: The decline of middle-income neighborhoods in metropolitan America. Washington, DC.
- Bruch, E. E., & Mare, R. D. (2006). Neighborhood Choice and Neighborhood Change. *American Journal of Sociology*, 112(3), 667–709. http://doi.org/10.1086/507856
- Brueckner, J. K., & Rosenthal, S. S. (2009). Gentrification and Neighborhood Housing Cycles: Will America's Future Downtowns Be Rich? *Review of Economics and Statistics*. http://doi.org/10.1162/rest.91.4.725
- Castells, M., & Mollenkopf, J. (1991). *Dual city: restructuring New York*. New York, NY: Russel Sage Foundation.
- Chen, W.-H., Myles, J., & Picot, G. (2012). Why Have Poorer Neighbourhoods Stagnated Economically while the Richer Have Flourished? Neighbourhood Income Inequality in Canadian Cities. *Urban Studies*, 49(4), 877–896.

- http://doi.org/10.1177/0042098011408142
- Clark, W. A. V. (1991). Residential Preferences and Neighborhood Racial Segregation: A Test of the Schelling Segregation Model. *Demography*, 28(1), 1. http://doi.org/10.2307/2061333
- Cohen, N., & Margalit, T. (2015). "There are Really Two Cities Here": Fragmented Urban Citizenship In Tel Aviv. *International Journal of Urban and Regional Research*, 39(4), 666–686. http://doi.org/10.1111/1468-2427.12260
- Cooke, T., & Marchant, S. (2006). The changing intrametropolitan location of high-poverty neighbourhoods in the US, 1990–2000. *Urban Studies*, 43(11), 1971–1989. http://doi.org/10.1080/00420980600897818
- Dawkins, C., & Nelson, A. C. (2002). Urban containment policies and housing prices: an international comparison with implications for future research. *Land Use Policy*, *19*(1), 1–12. http://doi.org/10.1016/S0264-8377(01)00038-2
- Fainstein, S. S., Gordon, I., & Harloe, M. (1992). *Divided cities: New York & London in the contemporary world.* Blackwell.
- Frenkel, A., Bendit, E., & Kaplan, S. (2013). Residential location choice of knowledge-workers: The role of amenities, workplace and lifestyle. *Cities*, *35*, 33–41. http://doi.org/10.1016/j.cities.2013.06.005
- Fry, R., & Taylor, P. (2012). The Rise of Residential Segregation by Income | Pew Research Center.
- Glaeser, E., & Gyourko, J. (2003). The Impact of Building Restrictions on Housing Affordability. *Economic Policy Review*, 9(2).
- Glaeser, E. L., Resseger, M., & Tobio, K. (2009). Inequality in cities. *Journal of Regional Science*, 49(4), 617–646. http://doi.org/10.1111/j.1467-9787.2009.00627.x
- Golan, A. (2002). Redistribution and Resistance: Urban Conflicts During and Following the 1948 War. *Journal of Modern Jewish Studies*, *1*(2), 117–130. http://doi.org/10.1080/147258802200002934
- Golan, A. (2010). Marginal populations and urban identity in time of emergency: The case of the 1936 refugees in Tel Aviv. *Journal of Modern Jewish Studies*, 9(2), 151–164. http://doi.org/10.1080/14725886.2010.486544
- Hamnett, C. (2001). Social segregation and social polarization. In R. Paddison (Ed.), *Handbook of urban studies*. London: SAGE.
- Hasson, S., & Choshen, M. (2003). The socio-spatial structure of the Tel-Aviv metropolitan area. The Floresheimer institute for policy studies (Vol. no. 1/49).
- Hedman, L., van Ham, M., & Manley, D. (2011). Neighbourhood Choice and Neighbourhood Reproduction. *Environment and Planning A*, *43*(6), 1381–1399. http://doi.org/10.1068/a43453
- Helman, A. (2010). *Young Tel Aviv: A Tale of Two Cities*. Waltham, Massaachusetts: Brandeis University Press.

- Hochstenbach, C., & Musterd, S. (2017). Gentrification and the suburbanization of poverty: changing urban geographies through boom and bust periods. *Urban Geography*,  $\theta(0)$ , 1–28. http://doi.org/10.1080/02723638.2016.1276718
- Hohenberg, P. M., & Lees, L. H. (1995). *The making of urban Europe, 1000-1994*. Cambridge, MA: Harvard University Press.
- Hulchanski, D. J. (2010). *The three citie within Toronto: Income Polarization Among Toronto's Neighbourhoods, 1970-2005*. Toronto. Retrieved from www.NeighbourhoodChange.ca
- Jargowsky, P. A. (2013). Concentration of Poverty in the New Millennium: Changes in Prevalence, Composition, and Location of High Poverty Neighborhoods.
- Kesteloot, C. (2005). Urban Socio-Spatial Configurations and the Future of European Cities. In Y. Kazepov (Ed.), *Cities of Europe: changing contexts, local arrangements, and the challenge to urban cohesion* (p. 342). Blackwell.
- Kipnis, B. A. (2004). Tel Aviv, Israel a world city in evolution: urban development at a deadend of the global economy. *Dela*, *21*(July 1983), 183–193.
- Krugman, P. (1999). The Role of Geography in Development. *International Regional Science Review*, 22(2), 142–161. http://doi.org/10.1177/016001799761012307
- Lee, S., & Leigh, N. G. (2007). Intrametropolitan Spatial Differentiation and Decline of Inner-Ring Suburbs. *Journal of Planning Education and Research*, 27(2), 146–164. http://doi.org/10.1177/0739456X07306393
- Marcińczak, S., Musterd, S., van Ham, M., & Tammaru, T. (2015). Inequality and rising levels of socio-economic segregation: Lessons from a pan-European Study. In T. Tammaru, M. van Ham, S. Marcińczak, & S. Musterd (Eds.), *Socio-Economic Segregation in European Capital Cities: East Meets West*. London: Routledge.
- Marcuse, P., & van Kempen, R. (2000). Globalizing cities: A new spatial order? (Studies in urban and social change), 2–5.
- Margalit, T., & Vertes, E. (2015). Planning allocations and the stubborn north—south divide in Tel Aviv—Jaffa. *Planning Theory & Practice*, *16*(2), 226–247. http://doi.org/10.1080/14649357.2015.1026925
- Marom, N. (2014). Planning as a principle of vision and division: a Bourdieusian view of Tel Aviv's urban development, 1920s–1950s. *Environment and Planning A*, 46(8), 1908–1926. http://doi.org/10.1068/a46301
- Massey, D. S. (1996). The Age of Extremes: Concentrated Affluence and Poverty in the Twenty-First Century. *Demography*, *33*(4), 395. http://doi.org/10.2307/2061773
- McFarlane, A. G. (2006). The New Inner City: Class Transformation Concentrated Affluence and the Obligations of the Police Power. *Journal of Constitutional Law*, 81, 1.
- Modai-Snir, T., & Plaut, P. O. (2015). Intra-metropolitan residential mobility and income sorting trends. *Letters in Spatial and Resource Sciences*, 8(3), 291–305. http://doi.org/10.1007/s12076-014-0133-z

- Modai-Snir, T., & van Ham, M. (2017). Structural and Exchange Components in Processes of Neighbourhood Change: A Social Mobility Approach. Retrieved from https://papers.ssrn.com/sol3/papers.cfm?abstract\_id=2956790
- Muth, R. F. (1973). A vintage model of the housing stock. *Papers of the Regional Science Association*, 30(1), 141–156. http://doi.org/10.1007/BF01941811
- Omer, I. (2010). Residential differentiation at two geographic scales The metropolitan area and the city: The case of Tel-Aviv. *Journal of Urban and Regional Analysis*, 2(2), 63–79.
- Quillian, L. (1999). Migration Patterns and the Growth of High-Poverty Neighborhoods, 1970-1990. *American Journal of Sociology*, 105(1), 1–37. http://doi.org/10.1086/210266
- Razin, E. (1996). Trends in the urban-rural fringe of the Tel-Aviv Metropolis and their implications for the organization of local government.
- Rosenthal, S. S. (2008). Old homes, externalities, and poor neighborhoods. A model of urban decline and renewal. *Journal of Urban Economics*, *63*(3), 816–840. http://doi.org/10.1016/j.jue.2007.06.003
- Rosenthal, S. S., & Ross, S. L. (2015). Change and Persistence in the Economic Status of Neighborhoods and Cities. *Handbook of Regional and Urban Economics*. http://doi.org/10.1016/B978-0-444-59531-7.00016-8
- Sassen, S. (1991). *The global city: New York, London, Tokyo*. Princeton: Princeton University Press.
- Schelling, T. C. (1971). Dynamic models of segregation†. *The Journal of Mathematical Sociology*, *I*(2), 143–186. http://doi.org/10.1080/0022250X.1971.9989794
- Soja, E. (2000). Postmetropolis: Critical studies of cities and regions. Oxford: Blackwell.
- Tammaru, T., Marcińczak, S., Van Ham, M., & Musterd, S. (2015). Socio-Economic Segregation in European Capital Cities. *Socio-Economic Segregation in European Capital Cities: East Meets West*, (9603). http://doi.org/doi:10.4324/9781315758879
- Van Criekingen, M., & Decroly, J.-M. (2003). Revisiting the Diversity of Gentrification: Neighbourhood Renewal Processes in Brussels and Montreal. *Urban Studies*, 40(12), 2451–2468. http://doi.org/10.1080/0042098032000136156
- van der Wusten, H., & Musterd, S. (1998). Welfare State Effects on Inequality and Segregation: Concluding Remarks. In S. Musterd & W. Ostendorf (Eds.), *Urban Segregation and the Welfare State. Inequality and Exclusion in western cities*. London: Routledge.
- van Kempen, R. (2007). Divided cities in the 21st century: challenging the importance of globalisation. *Journal of Housing and the Built Environment*, 22(1), 13–31. http://doi.org/10.1007/s10901-006-9064-3
- Van Kerm, P. (2004). What lies behind income mobility? Reranking and distributional change in Belgium, Western Germany and the USA. *Economica*, 71(282), 223–239. http://doi.org/10.1111/j.0013-0427.2004.00367.x

- Wei, F., & Knox, P. L. (2014). Neighborhood Change in Metropolitan America, 1990 to 2010. *Urban Affairs Review*, 50(4), 459–489. http://doi.org/10.1177/1078087413501640
- Wilson, W. J. (1987). *The truly disadvantaged: the inner city, the underclass, and public policy*. University of Chicago Press.
- Zukin, S. (1987). Gentrification: Culture and Capital in the Urban Core. *Annual Review of Sociology*. Annual Reviews. http://doi.org/10.2307/2083243